### 340 Acre Redwood County MN Farmland Auction

Date: Thursday, May 30,2024, 10:00 A.M.

**Owner: RTKST Limited Partnership** 

Parcel 1- 160 deeded acres; the NE 1/4 of Section 14, Granite Rock Twp, Redwood County, Appx. 166.61 tillable, CPI of 92.



Parcel 2- 20 deeded acres located in the SE 1/4 of Section 11, Granite Rock Twp, Redwood County. Appx. 20.06 tillable acres with a CPI rating of 91.9.

Parcel 3- 160 deeded acres located in the S 1/2 of Section 18, Granite Rock Twp, Redwood County. Appx. 163.57 tillable acres with a CPI rating of 91.8.

Auctioneers Note: Deutz Auctions will be selling 340 acres of quality productive farmland in 3 separate parcels. Properties are located near the city of Lucan, MN. This will be a live auction held at Knott's Corner Bar & Grill. No buyer's premium charged, all are welcome. Establish credit with auctioneers prior to sale. Contact auctioneer Jordan Deutz at (507) 530-1141, or visit our website www.deutzauctions.com for more information.



Terms: 15% down payment due sale day; balance due at closing on or near August 1, 2024. Land is rented for the 2024 growing season and possession will take place after 2024 crops are removed, tillage will be responsibility of the new buyer. All 2024 taxes will be paid by sellers. Announcements sale day are final.

Closing Attorney: Paul Goode, Marshall, MN.

### **EUTZAUCTIONS.COM** for more information & upcoming auctions!



Licensed Auctioneers: Tim, Chuck, Troy, Cory, & Jordan - LIC# 42-21-008

Phone: 507-530-1141 \*All phone numbers listed on our website





Tract Number : 11226

**Description** : S3/4E2SW4 S3/4W2SE4 W2E2SE4 18 GR 111 38

FSA Physical Location : MINNESOTA/REDWOOD

ANSI Physical Location : MINNESOTA/REDWOOD

BIA Unit Range Number

**HEL Status** 

: NHEL: No agricultural commodity planted on undetermined fields

Wetland Status : Tract does not contain a wetland

WL Violations : None

Owners : RTKST LIMITED PARTNERSHIP

Other Producers :

Recon ID : None

	Tract Land Data											
Farm Land	Cropland	DCP Cropland	WBP	EWP	WRP	GRP	Sugarcane					
165.67	163.57	163.57	0.00	0.00	0.00	0.00	0.0					
State Conservation	Other Conservation	Effective DCP Cropland	Double Cropped	CRP	MPL	DCP Ag. Rel Activity	SOD					
0.00	0.00	163.57	0.00	0.00	0.00	0.00	0.00					

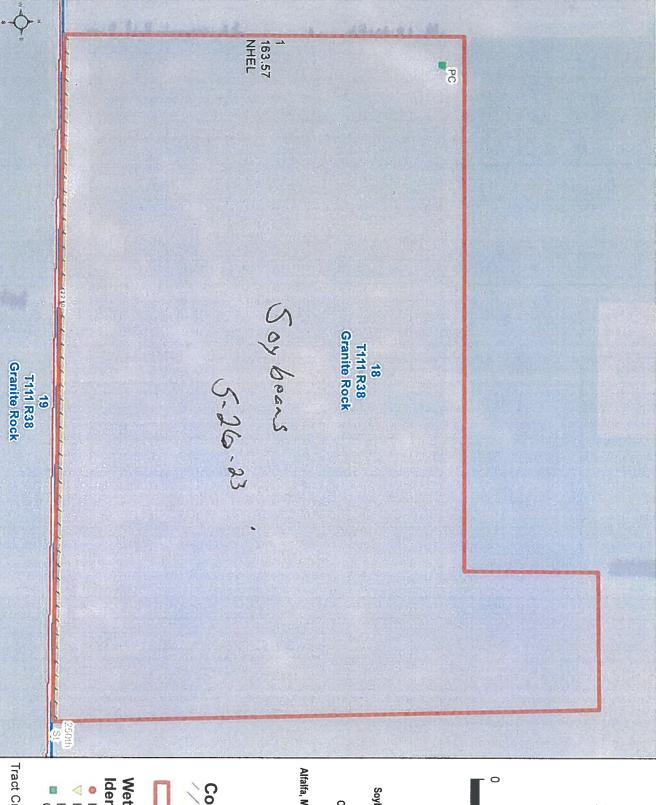
	DCP Crop Data										
Crop Name	Base Acres	CCC-505 CRP Reduction Acres	PLC Yield								
Wheat	1.20	0.00	38								
Corn	96.90	0.00	168								
Soybeans	64.10	0.00	43								

TOTAL 162.20 0.00

NOTES



# Department of Redwood County, Minnesota Agriculture



### **Farm 436**

### **Tract 11226**

2023 Program Year Map Created April 24, 2023



Alfalfa, Mixed Forage AGM, GMA, IGS = for forage Soybeans = common soybeans for grain
Wheat = HRS, HRW = Grain Oats and Barley = Spring for grain Sunflower = Oil, Non-Oil = Grain Shares are 100% operator Unless otherwise noted: Corn = yellow for grain Crops are non-irrigated Beans = Dry Edible Peas = process Rye = for grain

## Common Land Unit

Canola = Spring for seed

NAG = for GZ

Non-Cropland Tract Boundary Cropland

### **Identifiers** Wetland Determination

- Restricted Use
- Limited Restrictions
- Exempt from Conservation
- Compliance Provisions

Tract Cropland Total: 163.57 acres

United States Department of Agriculture (USDA) Farm Service Agency (FSA) maps are for FSA Program administration only. This map does not represent a legal survey or reflect actual ownership, rather it depicts the information provided directly from the producer and/or National Agricultural Imagery Program (NAIP) imagery. The producer accepts the data as is and assumes all risks associated with its use. USDA-FSA assumes no responsibility for actual or consequential damage incurred as a result of any user's reliance on this data outside FSA Programs. Wetland identifiers do not represent the size, shape, or specific determination of the area. Refer to your original determination (CPA-026 and attached maps) for exact boundaries and determinations or contact USDA Natural Resources Conservation Service (NRCS). This map displays the 2021 NAIP imagery.

**MINNESOTA** REDWOOD

Form: FSA-156EZ

**United States Department of Agriculture** 

**Abbreviated 156 Farm Record** 

Farm Service Agency

**FARM: 7081** 

Prepared: 3/12/24 2:29 PM CST

Crop Year: 2024

**Operator Name** 

CRP Contract Number(s)

See Page 2 for non-discriminatory Statements.

Recon ID

: None

**Transferred From** 

: None

ARCPLC G/I/F Eligibility

: Eligible

			F	arm Land D	ata				
Farmland	Cropland	DCP Cropland	WBP	EWP	WRP	GRP	Sugarcane	Farm Status	Number Of Tracts
186.67	186.67	186.67	0.00	0.00	0.00	0.00	0.0	Active	1
State Conservation	Other Conservation	Effective DCP	Effective DCP Cropland		Double Cropped		MPL	DCP Ag.Rel. Activity	SOD
0.00	0.00	186.67	19	0.	00	0.00	0.00	0.00	0.00

Crop Election Choice								
ARC Individual	ARC County	Price Loss Coverage						
None	None	CORN, SOYBN						

DCP Crop Data								
Crop Name	Base Acres	CCC-505 CRP Reduction Acres	PLC Yield	HIP				
Corn	91.80	0.00	163					
Soybeans	91.80	0.00	43					

**TOTAL** 

183.60

0.00

### NOTES

**Tract Number** 

: 10815

Description

: NE4 14, S2SE4SE4 11 GR 111 38

**FSA Physical Location** 

: MINNESOTA/REDWOOD

ANSI Physical Location

: MINNESOTA/REDWOOD

**BIA Unit Range Number** 

**HEL Status** 

: NHEL: No agricultural commodity planted on undetermined fields

**Wetland Status** 

: Tract does not contain a wetland

**WL Violations** 

Owners

: RTKST LIMITED PARTNERSHIP

Other Producers

Recon ID

: None

	Tract Land Data									
Farm Land	Cropland	DCP Cropland	WBP	EWP	WRP	GRP	Sugarcane			
186.67	186.67	186.67	0.00	0.00	0.00	0.00	0.0			

MINNESOTA REDWOOD

Form: FSA-156EZ



**FARM**: 7081

Prepared: 3/12/24 2:29 PM CST

Crop Year: 2024

### **Abbreviated 156 Farm Record**

Tract 10815 Continued ...

State Conservation	Other Conservation	Effective DCP Cropland	Double Cropped	CRP	MPL	DCP Ag. Rel Activity	SOD
0.00	0.00	186.67	0.00	0.00	0.00	0.00	0.00

DCP C	rop	Data
-------	-----	------

Crop Name	Base Acres	CCC-505 CRP Reduction Acres	PLC Yield
Corn	91.80	0.00	163
Soybeans	91.80	0.00	43

TOTAL 183.60 0.00

### NOTES

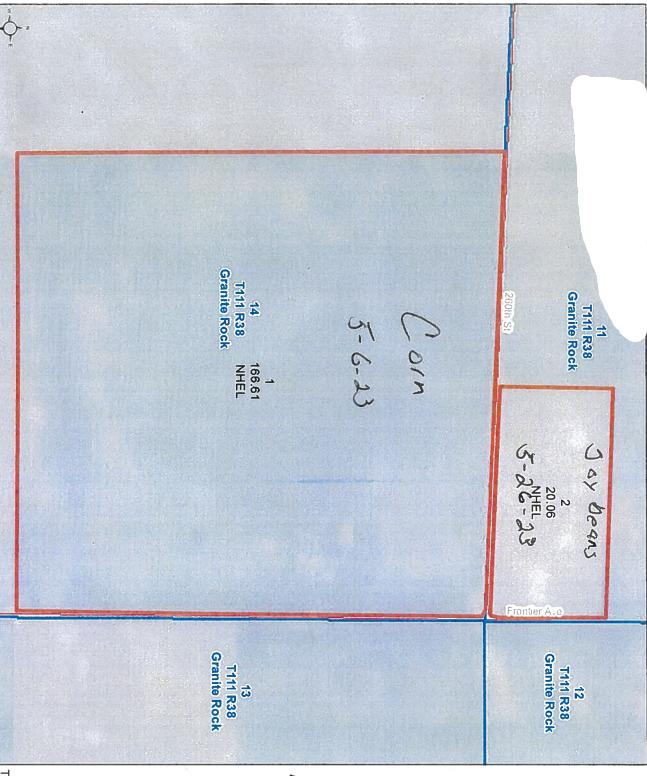
In accordance with Federal civil rights law and U.S. Department of Agriculture (USDA) civil rights regulations and policies, the USDA, its Agencies, offices, and employees, and institutions participating in or administering USDA programs are prohibited from discriminating based on race, color, national origin, religion, sex, gender identity (including gender expression), sexual orientation, disability, age, marital status, family/parental status, income derived from a public assistance program, political beliefs, or reprisal or retaliation for prior civil rights activity, in any program or activity conducted or funded by USDA (not all bases apply to all programs). Remedies and complaint filing deadlines vary by program or incident.

Persons with disabilities who require alternative means of communication for program information (e.g., Braille, large print, audiotape, American Sign Language, etc.) should contact the responsible Agency or USDA's TARGET Center at (202) 720-2600 (voice and TTY) or contact USDA through the Federal Relay Service at (800) 877-8339. Additionally, program information may be made available in languages other than English.

To file a program discrimination complaint, complete the USDA Program Discrimination Complaint Form, AD-3027, found online at <a href="http://www.ascr.usda.gov/complaint\_filing\_cust.html">http://www.ascr.usda.gov/complaint\_filing\_cust.html</a> and at any USDA office or write a letter addressed to USDA and provide in the letter all of the information requested in the form. To request a copy of the complaint form, call (866) 632-9992. Submit your completed form or letter to USDA by: (1) mail: U.S. Department of Agriculture Office of the Assistant Secretary for (3) e-mail: program.intake@usda.gov. USDA is an equal opportunity provider, employer, and lender.



Agriculture Redwood County, Minnesota



### Farm 7081

### Tract 10815

2023 Program Year

Map Created April 24, 2023

Feet

Soybeans = common soybeans for grain Shares are 100% operator Unless otherwise noted: Corn = yellow for grain Crops are non-irrigated

Oats and Barley = Spring for grain Sunflower = Oil, Non-Oil = Grain Wheat = HRS, HRW = Grain Rye = for grain

Alfalfa, Mixed Forage AGM, GMA, IGS = for forage Canola = Spring for seed Beans = Dry Edible Peas = process NAG = for GZ

### **Common Land Unit** Cropland

Tract Boundary

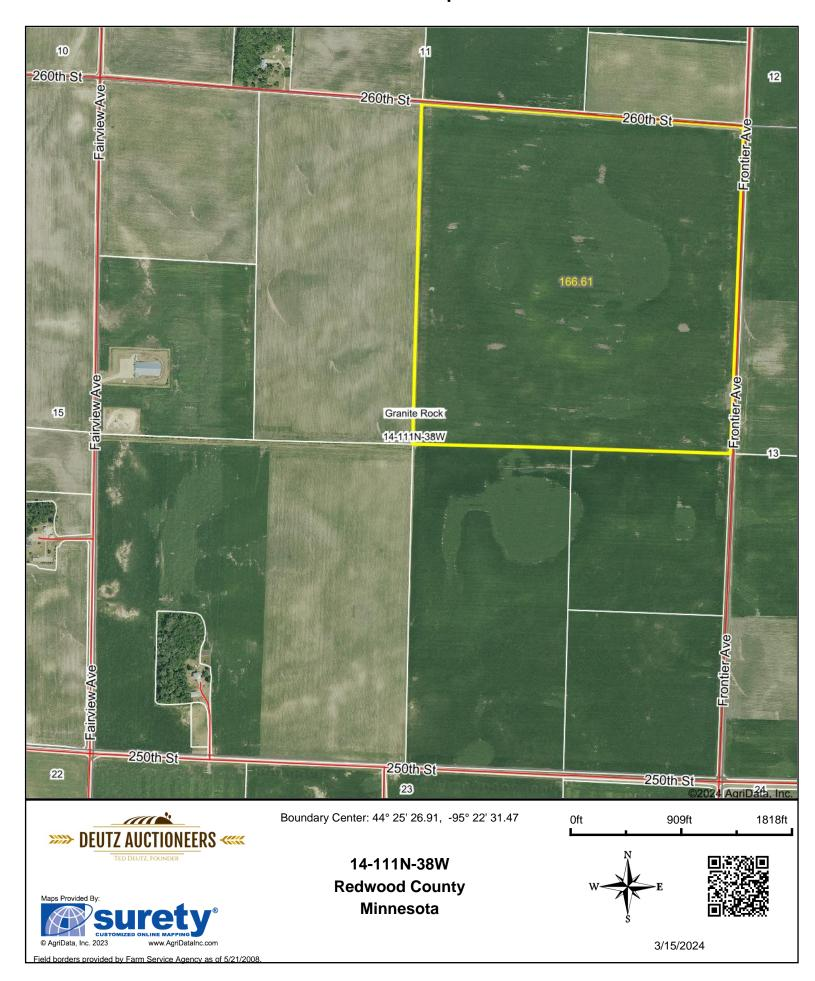
### Wetland Determination Identifiers

- Restricted Use
- Limited Restrictions
- Compliance Provisions **Exempt from Conservation**

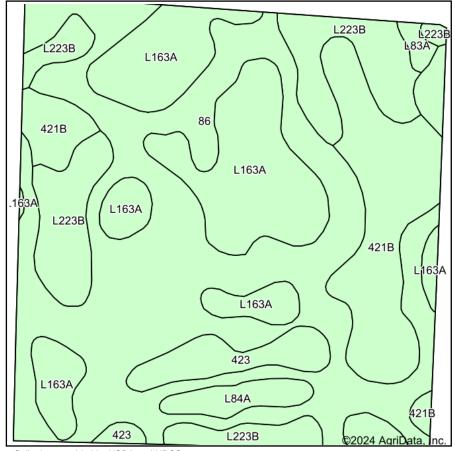
Tract Cropland Total: 186.67 acres

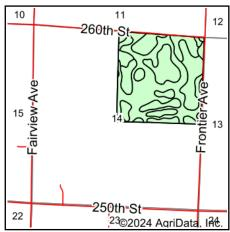
United States Department of Agriculture (USDA) Farm Service Agency (FSA) maps are for FSA Program administration only. This map does not represent a legal survey or reflect actual ownership, rather it depicts the information provided directly from the producer and/or National Agricultural Imagery Program (NAIP) imagery. The producer accepts the data 'as is' and assumes all risks associated with its use. USDA-FSA assumes no responsibility for actual or consequential damage incurred as a result of any user's reliance on this data outside FSA Programs. Wetland identifiers do not represent the size, shape, or specific determination of the area. Refer to your original determination (CPA-026 and attached maps) for exact boundaries and determinations or contact USDA Natural Resources Conservation Service (NRCS). This map displays the 2021 NAIP imagery.

### **Aerial Map**



### Soils Map





State: Minnesota
County: Redwood
Location: 14-111N-38W
Township: Granite Rock

Acres: **166.61**Date: **3/15/2024** 







Soils data provided by USDA and NRCS.

Area Sy	mbol: MN127, Soil Area Version	: 22							
Code	Soil Description	Acres	Percent of field	Non-Irr Class *c	Productivity Index	*n NCCPI Overall	*n NCCPI Corn	*n NCCPI Small Grains	*n NCCPI Soybeans
86	Canisteo clay loam, 0 to 2 percent slopes	73.84	44.3%	llw	93	81	71	65	81
L163A	Okoboji silty clay loam, 0 to 1 percent slopes	36.07	21.6%	IIIw	86	77	74	74	74
421B	Amiret loam, 2 to 6 percent slopes	23.58	14.2%	lle	98	83	73	69	83
L223B	Amiret-Swanlake loams, 2 to 6 percent slopes	22.12	13.3%	lle	92	81	71	66	81
423	Seaforth loam, 1 to 3 percent slopes	6.54	3.9%	lls	95	84	69	65	84
L84A	Glencoe clay loam, 0 to 1 percent slopes	3.49	2.1%	IIIw	86	77	76	69	76
L83A	Webster clay loam, 0 to 2 percent slopes	0.97	0.6%	llw	93	83	78	70	82
	•	Weig	hted Average	2.24	92	*n 80.5	*n 72	*n 67.8	*n 79.8

<sup>\*</sup>n: The aggregation method is "Weighted Average using all components"

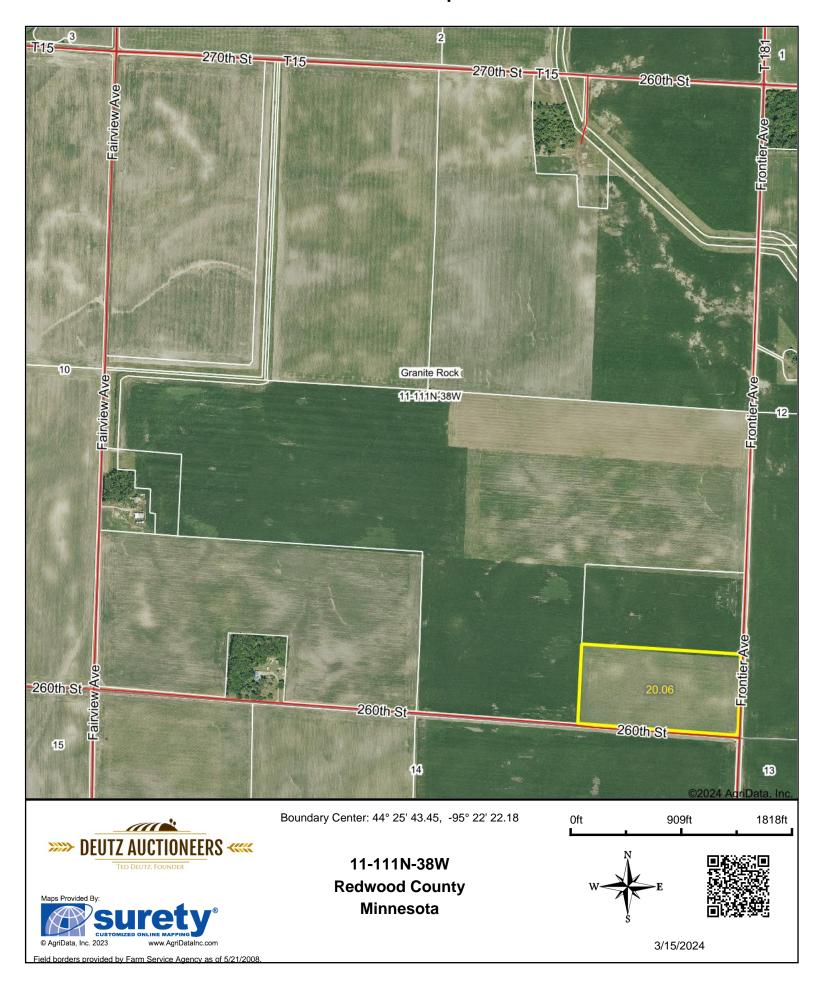
<sup>\*</sup>c: Using Capabilities Class Dominant Condition Aggregation Method

PRCL# RCPT# 1477 54-014-1020 **JEAN PRICE** TAXES PAID BY ACH REDWOOD CO. AUD./TREAS. TC 10,234 11,974 **BOX 130 REDWOOD FALLS, MN 56283** Values and Classification STATEMENT 507-637-4013 Taxes Payable Year 2022 2023 TOWN OF GRANITE ROCK www.redwoodcounty-mn.us **Estimated Market Value:** 1,023,400 1,197,400 Step **Homestead Exclusion:** 1 **Taxable Market Value:** 1,023,400 1,197,400 Property ID Number: 54-014-1020 New Improve/Expired Excls: Property Description: SECT-14 TWP-111 RANG-38 **Property Class:** AGRI NON-HSTD AGRI NON-HSTD NE1/4 160. A Sent in March 2022 Proposed Tax Step \* Does Not Include Special Assessments 5,596.00 2 Sent in November 2022 RTKST LIMITED PARTNERSHIP 9426-T **Property Tax Statement** Step % KATHY VERBRUGGE First half Taxes: 2,845.00 ACRES 160.00 41 SUMMIT FARM LN Second half Taxes: 3 2.845.00 ST PAUL MN 55110-3109 Total Taxes Due in 2023 5,690.00 You may be eligible for one or even two refunds to \$\$\$ reduce your property tax. Read the back of this statement to find out how to apply. Taxes Payable Year: 2022 .00 1. Use this amount on Form M1PR to see if you are eligible for a homestead credit refund ...... File by August 15th. IF BOX IS CHECKED, YOU OWE DELINQUENT TAXES AND ARE NOT ELIGIBLE 2. Use these amounts on Form M1PR to see if you are eligible for a special refund .00 6,096.04 **Property Tax** 3. Property taxes before credits 5,894.79 and Credits 4. A. Agricultural and rural land tax credits .00 00 B. Other credits to reduce your property tax ..... 492.71 565.94 5. Property taxes after credits 5,402.08 5,530.10 **Property Tax** 3,962.82 4,228.70 6. County by Jurisdiction 7. City or Town 594.90 583.37 .00 .00 8. State General Tax 9. School District: 328.46 242.54 640 A. Voter approved levies ..... B. Other local levies ..... 500.04 459.09 A. REGIONAL DEVELOPMENT 15.86 16.40 10. Special Taxing Districts: В. C. D 11. Non-school voter approved referenda levies 5,402.08 5,530.10 12. Total property tax before special assessments 95.00 **Special Assessments** 681 CO 21 on Your Property 52.84 B. 1401 CO 37 12.06 **PRIN** 159.90 C. 7161 JUD 31 R & L INT D. TOT 159.90 E. 5,600.00 5.690.00 14. YOUR TOTAL PROPERTY TAX AND SPECIAL ASSESSMENTS 2 2nd Half Pay Stub 2023 1st Half DETACH AND RETURN THIS STUB WITH YOUR SECOND HALF PAYMENT DETACH AND RETURN THIS STUB WITH YOUR FIRST HALF PAYMENT Pay Stub 2023 MAKE CHECKS PAYABLE TO: REDWOOD COUNTY AUD./TREAS. MAKE CHECKS PAYABLE TO: REDWOOD COUNTY AUD./TREAS. IF YOU PAY YOUR TAXES LATE, YOU WILL BE CHARGED A PENALTY. SEE BACK FOR RATE IF YOU PAY YOUR TAXES LATE, YOU WILL BE CHARGED A PENALTY. SEE BACK FOR RATE RCPT# PRCL# 54-014-1020 1477 PRCL# 54-014-1020 RCPT# 1477 AGRI NON-HSTD AGRI NON-HSTD TAXES PAID BY ACH TAXES PAID BY ACH **AMOUNT DUE** AMOUNT DUE TOTAL TAX 5,690.00 2,845.00 MAY 15, 2023 **NOVEMBER 15, 2023** 1ST HALF TAX 2,845.00 2ND HALF TAX **PENALTY** PENALTY NO RECEIPT SENT UNLESS REQUESTED. NO RECEIPT SENT UNLESS REQUESTED **TOTAL** TOTAL YOUR CANCELLED CHECK IS YOUR RECEIPT YOUR CANCELLED CHECK IS YOUR RECEIPT RTKST LIMITED PARTNERSHIP 9426-T RTKST LIMITED PARTNERSHIP 9426-T % KATHY VERBRUGGE % KATHY VERBRUGGE 41 SUMMIT FARM LN 41 SUMMIT FARM LN ST PAUL MN 55110-3109 ST PAUL MN 55110-3109 MAIL TO: MAIL TO: JEAN PRICE **JEAN PRICE** REDWOOD CO. AUD./TREAS. REDWOOD CO. AUD./TREAS. **BOX 130 BOX 130** LIST ADDRESS CORRECTION LIST ADDRESS CORRECTION **REDWOOD FALLS, MN 56283 REDWOOD FALLS, MN 56283** 

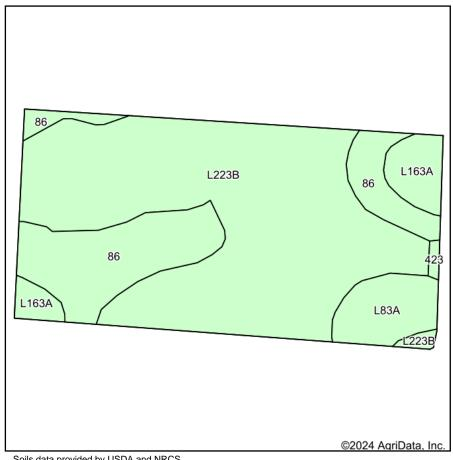
ON BACK OF STUB

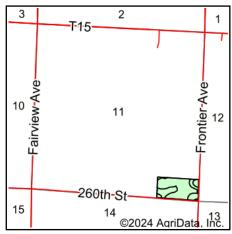
ON BACK OF STUB

### **Aerial Map**



### **Soils Map**





State: Minnesota County: Redwood Location: 11-111N-38W Township: **Granite Rock** 

Acres: 20.06 Date: 3/15/2024







Soils data provided by USDA and NRCS.

Area S	ymbol: MN127, Soil Area Version	: 22			-				-
Code	Soil Description	Acres	Percent of field	Non-Irr Class *c	Productivity Index	*n NCCPI Overall	*n NCCPI Corn	*n NCCPI Small Grains	*n NCCPI Soybeans
L223B	Amiret-Swanlake loams, 2 to 6 percent slopes	13.01	64.9%	lle	92	81	71	66	81
86	Canisteo clay loam, 0 to 2 percent slopes	4.38	21.8%	llw	93	81	71	65	81
L83A	Webster clay loam, 0 to 2 percent slopes	1.40	7.0%	llw	93	83	78	70	82
L163A	Okoboji silty clay loam, 0 to 1 percent slopes	1.18	5.9%	IIIw	86	77	74	74	74
423	Seaforth loam, 1 to 3 percent slopes	0.09	0.4%	lls	95	84	69	65	84
	Weighted Average				91.9	*n 80.9	*n 71.7	*n 66.5	*n 80.7

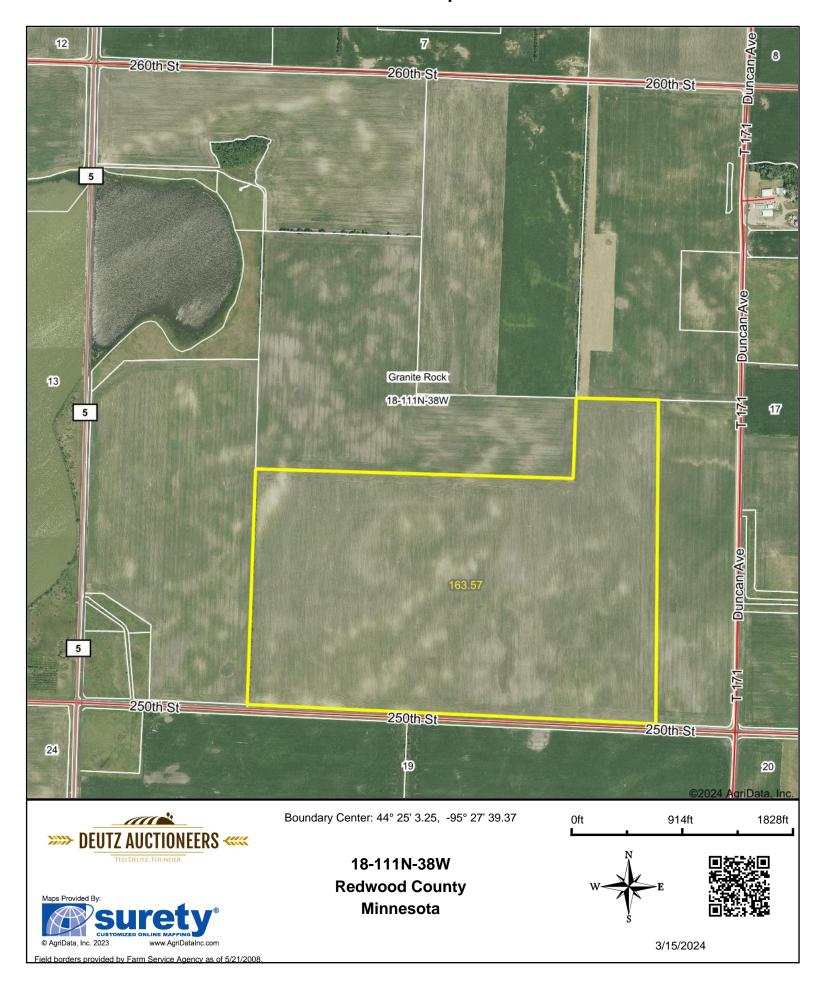
<sup>\*</sup>n: The aggregation method is "Weighted Average using all components" \*c: Using Capabilities Class Dominant Condition Aggregation Method

PRCL# RCPT# 54-011-4020 1463 **JEAN PRICE** TAXES PAID BY ACH REDWOOD CO. AUD./TREAS. TC 875 1,023 **BOX 130 REDWOOD FALLS, MN 56283** Values and Classification STATEMENT 507-637-4013 Taxes Payable Year 2022 2023 TOWN OF GRANITE ROCK www.redwoodcounty-mn.us **Estimated Market Value:** 87,500 102,300 Step **Homestead Exclusion:** 1 **Taxable Market Value:** 87,500 102,300 Property ID Number: 54-011-4020 New Improve/Expired Excls: Property Description: SECT-11 TWP-111 RANG-38 AGRI NON-HSTD AGRI NON-HSTD **Property Class:** S1/2 SE1/4 SE1/4, 20.A Sent in March 2022 Proposed Tax Step \* Does Not Include Special Assessments 478.00 2 Sent in November 2022 RTKST LIMITED PARTNERSHIP 9426-T **Property Tax Statement** Step % KATHY VERBRUGGE First half Taxes: 236.00 **ACRES** 20.00 41 SUMMIT FARM LN Second half Taxes: 3 236.00 ST PAUL MN 55110-3109 Total Taxes Due in 2023 472.00 You may be eligible for one or even two refunds to \$\$\$ reduce your property tax. Read the back of this statement to find out how to apply. Taxes Payable Year: 2022 .00 1. Use this amount on Form M1PR to see if you are eligible for a homestead credit refund ...... File by August 15th. IF BOX IS CHECKED, YOU OWE DELINQUENT TAXES AND ARE NOT ELIGIBLE 2. Use these amounts on Form M1PR to see if you are eligible for a special refund .00 **Property Tax** 3. Property taxes before credits 504.13 520.35 and Credits 4. A. Agricultural and rural land tax credits .00 00 B. Other credits to reduce your property tax 42.13 48.35 5. Property taxes after credits ..... 462.00 472.00 **Property Tax** 338.95 360.82 6. County by Jurisdiction 7. City or Town 50.86 49.84 .00 8. State General Tax .00 9. School District: 28.07 20.71 640 A. Voter approved levies B. Other local levies ..... 42.76 39.23 A. REGIONAL DEVELOPMENT 1.36 1.40 10. Special Taxing Districts: В. C. D 11. Non-school voter approved referenda levies 462.00 472.00 12. Total property tax before special assessments **Special Assessments** 13. A. on Your Property В. C. D. E 462.00 472.00 14. YOUR TOTAL PROPERTY TAX AND SPECIAL ASSESSMENTS 1st Half DETACH AND RETURN THIS STUB WITH YOUR SECOND HALF PAYMENT DETACH AND RETURN THIS STUB WITH YOUR FIRST HALF PAYMENT Pay Stub 2023 MAKE CHECKS PAYABLE TO: REDWOOD COUNTY AUD./TREAS. MAKE CHECKS PAYABLE TO: REDWOOD COUNTY AUD./TREAS. IF YOU PAY YOUR TAXES LATE, YOU WILL BE CHARGED A PENALTY. SEE BACK FOR RATE IF YOU PAY YOUR TAXES LATE, YOU WILL BE CHARGED A PENALTY. SEE BACK FOR RATE RCPT# PRCL# 54-011-4020 1463 PRCL# 54-011-4020 RCPT# 1463 AGRI NON-HSTD AGRI NON-HSTD TAXES PAID BY ACH TAXES PAID BY ACH **AMOUNT DUE** AMOUNT DUE TOTAL TAX 472.00 236.00 MAY 15, 2023 236.00 **NOVEMBER 15, 2023** 1ST HALF TAX 2ND HALF TAX **PENALTY** PENALTY NO RECEIPT SENT UNLESS REQUESTED. NO RECEIPT SENT UNLESS REQUESTED **TOTAL** TOTAL YOUR CANCELLED CHECK IS YOUR RECEIPT YOUR CANCELLED CHECK IS YOUR RECEIPT RTKST LIMITED PARTNERSHIP 9426-T RTKST LIMITED PARTNERSHIP 9426-T % KATHY VERBRUGGE % KATHY VERBRUGGE 41 SUMMIT FARM LN 41 SUMMIT FARM LN ST PAUL MN 55110-3109 ST PAUL MN 55110-3109 MAIL TO: MAIL TO: JEAN PRICE **JEAN PRICE** REDWOOD CO. AUD./TREAS. REDWOOD CO. AUD./TREAS. **BOX 130 BOX 130** LIST ADDRESS CORRECTION LIST ADDRESS CORRECTION **REDWOOD FALLS, MN 56283 REDWOOD FALLS, MN 56283** 

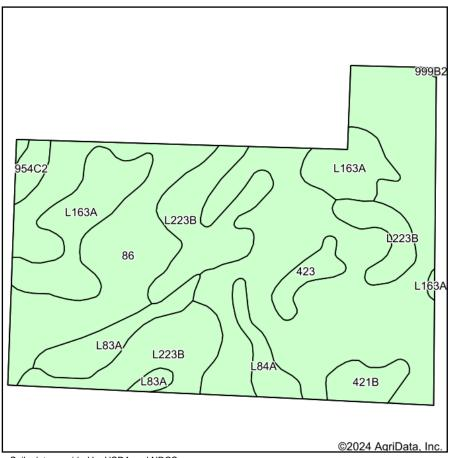
ON BACK OF STUB

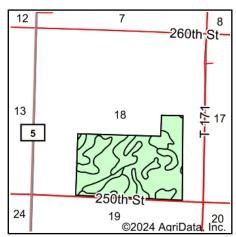
ON BACK OF STUB

### **Aerial Map**



### **Soils Map**





State: Minnesota
County: Redwood
Location: 18-111N-38W
Township: Granite Rock

Acres: **163.57**Date: **3/15/2024** 







Soils data provided by USDA and NRCS.

Area Sy	mbol: MN127, Soil Area Version: 22								
Code	Soil Description	Acres	Percent of field	Non-Irr Class *c	Productivity Index	*n NCCPI Overall	*n NCCPI Corn	*n NCCPI Small Grains	*n NCCPI Soybeans
86	Canisteo clay loam, 0 to 2 percent slopes	95.17	58.2%	llw	93	81	71	65	81
L223B	Amiret-Swanlake loams, 2 to 6 percent slopes	28.70	17.5%	lle	92	81	71	66	81
L163A	Okoboji silty clay loam, 0 to 1 percent slopes	18.84	11.5%	IIIw	86	77	74	74	74
L83A	Webster clay loam, 0 to 2 percent slopes	7.45	4.6%	llw	93	83	78	70	82
421B	Amiret loam, 2 to 6 percent slopes	4.03	2.5%	lle	98	83	73	69	83
L84A	Glencoe clay loam, 0 to 1 percent slopes	3.92	2.4%	IIIw	86	77	76	69	76
423	Seaforth loam, 1 to 3 percent slopes	3.20	2.0%	lls	95	84	69	65	84
954C2	Storden-Ves complex, 6 to 10 percent slopes, moderately eroded	2.14	1.3%	IIIe	77	72	67	61	72
999B2	Ves-Estherville-Storden complex, 3 to 6 percent slopes, eroded	0.12	0.1%	lle	69	59	59	51	53
	l	Weig	hted Average	2.15	91.8	*n 80.5	*n 71.7	*n 66.6	*n 80.1

<sup>\*</sup>n: The aggregation method is "Weighted Average using all components"

<sup>\*</sup>c: Using Capabilities Class Dominant Condition Aggregation Method

PRCL# RCPT# 54-018-3040 1524 **JEAN PRICE** TAXES PAID BY ACH REDWOOD CO. AUD./TREAS. TC 10,265 12,011 **BOX 130 REDWOOD FALLS, MN 56283** Values and Classification STATEMENT 507-637-4013 Taxes Payable Year 2022 2023 TOWN OF GRANITE ROCK www.redwoodcounty-mn.us **Estimated Market Value:** 1,026,500 1,201,100 Step **Homestead Exclusion:** 1 Property ID Number: 54-018-3040 **Taxable Market Value:** 1,026,500 1,201,100 New Improve/Expired Excls: Property Description: SECT-18 TWP-111 RANG-38 AGRI NON-HSTD AGRI NON-HSTD **Property Class:** S3/4 E1/2 SW1/4 & S3/4 W1/2 SE1/4 & W1/2 E1/2 SE1/4, 160,A Sent in March 2022 Proposed Tax Step \* Does Not Include Special Assessments 5,096.00 2 Sent in November 2022 RTKST LIMITED PARTNERSHIP 9426-T **Property Tax Statement** Step % KATHY VERBRUGGE First half Taxes: 3,049.00 ACRES 160.00 41 SUMMIT FARM LN Second half Taxes: 3 3.049.00 ST PAUL MN 55110-3109 Total Taxes Due in 2023 6,098.00 You may be eligible for one or even two refunds to \$\$\$ reduce your property tax. Read the back of this statement to find out how to apply. Taxes Payable Year: 2022 .00 1. Use this amount on Form M1PR to see if you are eligible for a homestead credit refund ...... File by August 15th. IF BOX IS CHECKED, YOU OWE DELINQUENT TAXES AND ARE NOT ELIGIBLE 2. Use these amounts on Form M1PR to see if you are eligible for a special refund .00 **Property Tax** 3. Property taxes before credits 4,827.85 5,105.88 and Credits 4. A. Agricultural and rural land tax credits .00 .00 B. Other credits to reduce your property tax 43.85 49.44 5. Property taxes after credits ..... 4,784.00 5,056.44 **Property Tax** 3,975.76 4,242.88 6. County by Jurisdiction 7. City or Town 596.70 585.18 .00 .00 8. State General Tax 9. School District: .00 .00 635 A. Voter approved levies B. Other local levies 195.63 211.92 A. REGIONAL DEVELOPMENT 15.91 16.46 10. Special Taxing Districts: В. C. D 11. Non-school voter approved referenda levies 4,784.00 5,056.44 12. Total property tax before special assessments **Special Assessments** 28.74 <sup>13. A.</sup> 7161 JUD 31 R & L on Your Property 1,012.82 B. 7401 LAT F JUD 31 **PRIN** 1,041.56 C. INT D. 1,041.56 E TOT 4,784.00 6.098.00 14. YOUR TOTAL PROPERTY TAX AND SPECIAL ASSESSMENTS 2 2nd Half Pay Stub 2023 1st Half DETACH AND RETURN THIS STUB WITH YOUR SECOND HALF PAYMENT DETACH AND RETURN THIS STUB WITH YOUR FIRST HALF PAYMENT Pay Stub 2023 MAKE CHECKS PAYABLE TO: REDWOOD COUNTY AUD./TREAS. MAKE CHECKS PAYABLE TO: REDWOOD COUNTY AUD./TREAS. IF YOU PAY YOUR TAXES LATE, YOU WILL BE CHARGED A PENALTY. SEE BACK FOR RATE IF YOU PAY YOUR TAXES LATE, YOU WILL BE CHARGED A PENALTY. SEE BACK FOR RATE RCPT# PRCL# 54-018-3040 1524 PRCL# 54-018-3040 RCPT# 1524 AGRI NON-HSTD AGRI NON-HSTD TAXES PAID BY ACH TAXES PAID BY ACH **AMOUNT DUE** AMOUNT DUE TOTAL TAX 6,098.00 3,049.00 MAY 15, 2023 **NOVEMBER 15, 2023** 3,049.00 2ND HALF TAX 1ST HALF TAX **PENALTY** PENALTY NO RECEIPT SENT UNLESS REQUESTED. NO RECEIPT SENT UNLESS REQUESTED. **TOTAL** TOTAL YOUR CANCELLED CHECK IS YOUR RECEIPT YOUR CANCELLED CHECK IS YOUR RECEIPT RTKST LIMITED PARTNERSHIP 9426-T RTKST LIMITED PARTNERSHIP 9426-T % KATHY VERBRUGGE % KATHY VERBRUGGE 41 SUMMIT FARM LN 41 SUMMIT FARM LN ST PAUL MN 55110-3109 ST PAUL MN 55110-3109 MAIL TO: MAIL TO: JEAN PRICE **JEAN PRICE** REDWOOD CO. AUD./TREAS. REDWOOD CO. AUD./TREAS. **BOX 130 BOX 130** LIST ADDRESS CORRECTION LIST ADDRESS CORRECTION **REDWOOD FALLS, MN 56283 REDWOOD FALLS, MN 56283** 

ON BACK OF STUB

ON BACK OF STUB