98.68 Acre Lincoln County MN Land Auction

Date: Tuesday, July 9, 2024. 10:00 A.M.

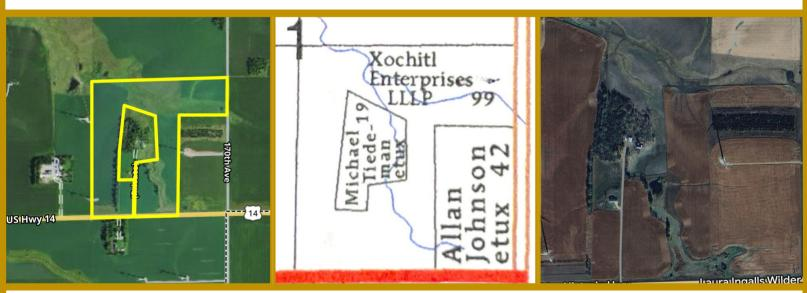
Owner: Xochitl Enterprises, LLLP

Parcel Description: 98.68 acres located in the SE 1/4 of Section

1, Verdi Township, Lincoln County, MN. Parcel ID# 15-0003-005



Auctioneer's Note: Deutz Auctions will be selling 98.68 deeded acres of farmland in Verdi township located 2 miles west of Lake Benton, MN. This parcel includes 69.18 tillable crop acres with a CPI of 85.2, appx. 28 acres of pasture, and a wind tower easement. This will be a live auction held on site. No buyer's premium charged, all are welcome. Establish credit with auctioneers prior to sale. Contact auctioneer Tim Deutz at (507) 530-4146, or visit our website at WWW.DEUTZAUCTIONS.COM.



Terms: 15% earnest money due sale day; balance due at closing no later than 90 days after sale date. Land is rented for the 2024 growing season and possession will take place after 2024 crops are removed. Possession of pasture will be January 1, 2025. All 2024 taxes will be paid by sellers. Announcements sale day are final.

Closing Attorney: Mike Cable, Marshall, MN.

EUTZAUCTIONS.COM for more information & upcoming auctions!



Licensed Auctioneers: Tim, Chuck, Troy, Cory, & Jordan - LIC# 42-21-008

Phone: 507-530-1141 *All phone numbers listed on our website






Lincoln County, Minnesota

Farm 6167 Tract 5699

2023 Program Year

Map Created April 04, 2023



Unless otherwise noted:
Shares are 100% operator
Crops are non-irrigated
Corn = yellow for grain
Soybeans = common soybeans for grain
Wheat = HRS, HRW = Grain
Sunflower = Oil, Non-Oil = Grain
Oats and Barley = Spring for grain
Rye = for grain
Peas = process
Alfalfa, Mixed Forage AGM, GMA, IGS = for forage
Beans = Dry Edible
NAG = for GZ
Canola = Spring for seed

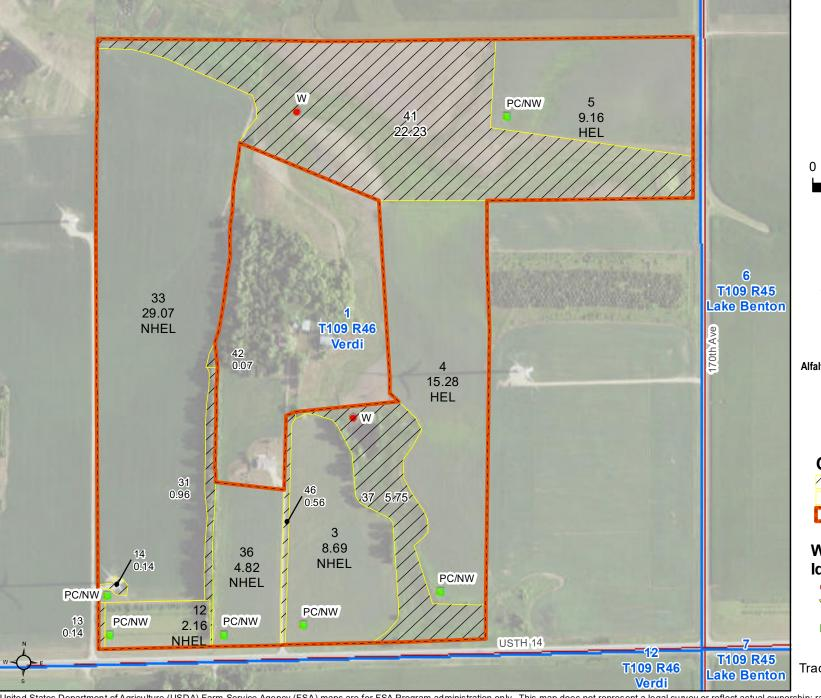
Common Land Unit

Non-Cropland
Cropland
Tract Boundary

Wetland Determination Identifiers

- Restricted Use
- ▼ Limited Restrictions
- Exempt from Conservation Compliance Provisions

Tract Cropland Total: 69.18 acres



MINNESOTA LINCOLN

United States Department of Agriculture Farm Service Agency

See Page 2 for non-discriminatory Statements.

Prepared: 3/6/24 8:14 AM CST

Crop Year: 2024

FARM: 6167

Abbreviated 156 Farm Record

Operator Name

Form: FSA-156EZ

CRP Contract Number(s)

Recon ID : 27-081-2017-87

: None

Transferred From : None ARCPLC G/I/F Eligibility : Eligible

	Farm Land Data											
Farmland	Cropland	DCP Cropland	WBP	EWP	WRP	GRP	Sugarcane	Farm Status	Number Of Tracts			
99.03	69.18	69.18	0.00	0.00	0.00	0.00	0.0	Active	1			
State Conservation	Other Conservation	Effective DCP Cropland		Double Cropped		CRP	MPL	DCP Ag.Rel. Activity	SOD			
0.00	0.00	69.18	8	0.00		0.00	0.00	0.00	0.00			

Crop Election Choice									
ARC Individual	ARC County	Price Loss Coverage							
None	CORN	None							

DCP Crop Data									
Crop Name	Base Acres	CCC-505 CRP Reduction Acres	PLC Yield	HIP					
Corn	29.83	0.00	159						

TOTAL 29.83 0.00

NOTES

: 5699 **Tract Number**

: W1/2 SE1/4 and N1/4 E1/2 SE1/4 1VERDI less farm Description

FSA Physical Location MINNESOTA/LINCOLN : MINNESOTA/LINCOLN **ANSI Physical Location**

BIA Unit Range Number

HEL Status : HEL field on tract. Conservation system being actively applied

: Tract contains a wetland or farmed wetland **Wetland Status**

WL Violations None

Owners

Other Producers : None

Recon ID : 27-081-2017-86

Tract Land Data											
Farm Land	Cropland	DCP Cropland	WBP	WBP EWP		GRP	Sugarcane				
99.03	69.18	69.18	0.00	0.00	0.00 0.00		0.0				
State Conservation	Other Conservation	Effective DCP Cropland	Double Cropped	CRP	MPL	DCP Ag. Rel Activity	SOD				
0.00	0.00	69.18	0.00	0.00	0.00	0.00	0.00				

MINNESOTA LINCOLN

Form: FSA-156EZ

USDA United States Department of Agriculture Farm Service Agency

Abbreviated 156 Farm Record

FARM: 6167

Prepared: 3/6/24 8:14 AM CST

Crop Year: 2024

Tract 5699 Continued ...

DCP Crop Data									
Crop Name	Base Acres	CCC-505 CRP Reduction Acres	PLC Yield						
Corn	29.83	0.00	159						

TOTAL 29.83 0.00

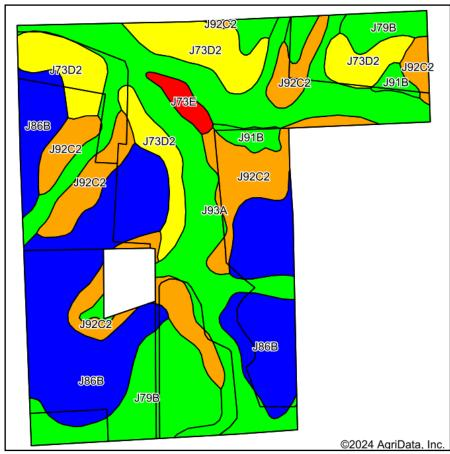
NOTES


In accordance with Federal civil rights law and U.S. Department of Agriculture (USDA) civil rights regulations and policies, the USDA, its Agencies, offices, and employees, and institutions participating in or administering USDA programs are prohibited from discriminating based on race, color, national origin, religion, sex, gender identity (including gender expression), sexual orientation, disability, age, marital status, family/parental status, income derived from a public assistance program, political beliefs, or reprisal or retaliation for prior civil rights activity, in any program or activity conducted or funded by USDA (not all bases apply to all programs). Remedies and complaint filing deadlines vary by program or incident.

Persons with disabilities who require alternative means of communication for program information (e.g., Braille, large print, audiotape, American Sign Language, etc.) should contact the responsible Agency or USDA's TARGET Center at (202) 720-2600 (voice and TTY) or contact USDA through the Federal Relay Service at (800) 877-8339. Additionally, program information may be made available in languages other than English.

To file a program discrimination complaint, complete the USDA Program Discrimination Complaint Form, AD-3027, found online at http://www.ascr.usda.gov/complaint-filing-cust.html and at any USDA office or write a letter addressed to USDA and provide in the letter all of the information requested in the form. To request a copy of the complaint form, call (866) 632-9992. Submit your completed form or letter to USDA by: (1) mail: U.S. Department of Agriculture Office of the Assistant Secretary for Civil Rights 1400 Independence Avenue, SW Washington, D.C. 20250-9410; (2) fax: (202) 690-7442; or (3) e-mail: program_intake@usda.gov. USDA is an equal opportunity provider, employer, and lender.

Soils Map





State: Minnesota County: Lincoln Location: 1-109N-46W

Township: Verdi Acres: 115.05 3/5/2024 Date:



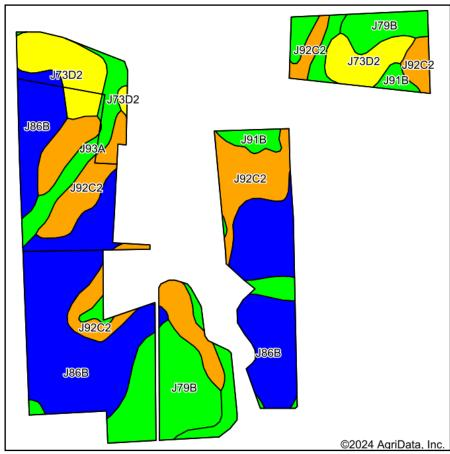



Soils data provided by USDA and NRCS.

Separate Separate				Woighto	d Average	2.48	466.8	84.4	*n 61.8	*n 55.3	*n 55.7	*n 61.5
Field Legend Class *c (lbs/acre/yr) Index Overall Corn Small Grains Soybeans	J73E		1.39	1.2%		Vle	0	29	44	43	38	44
Field Legend Class *c (lbs/acre/yr) Index Overall Corn Small Grains Soybeans	J91B	substratum, 2 to 6 percent	1.92	1.7%		lle	0	97	70	60	64	69
Field Legend Class *c (Ibs/acre/yr) Index Overall Corn Small Grains Soybeans	J79B	complex, 1 to 6 percent	13.99	12.2%		lle	3839	94	68	58	57	68
Soybeans J86B Vienna silty clay loam, 3 to 6 percent slopes Security Security	J73D2	percent slopes,	15.26	13.3%		IVe	0	63	48	47	46	48
Field Legend Class *c (lbs/acre/yr) Index Overall Corn Small Grains Soybeans	J92C2	to 12 percent slopes,	19.34	16.8%		IIIe	0	76	54	50	49	54
J86B Vienna silty clay loam, 3 to 34.23 29.8%	J93A	complex, 0 to 2 percent	28.92	25.1%		llw	0	92	70	59	61	69
field Legend Class *c (lbs/acre/yr) Index Overall Corn Small Soybeans	J86B		34.23	29.8%		lle	0	90	63	58	59	63
	Code	Soil Description	Acres								Small	

*n: The aggregation method is "Weighted Average using all components" *c: Using Capabilities Class Dominant Condition Aggregation Method

Soils Map





State: Minnesota County: Lincoln Location: 1-109N-46W

Township: Verdi Acres: 70.25 3/5/2024 Date:





Soils data provided by USDA and NRCS.

Area Sy	mbol: MN081, Soil Area V	ersion: 2	22								
Code	Soil Description	Acres	Percent of field	PI Legend	Non-Irr Class *c	Range Production (lbs/acre/yr)	Productivity Index	*n NCCPI Overall	*n NCCPI Corn	*n NCCPI Small Grains	*n NCCPI Soybeans
J86B	Vienna silty clay loam, 3 to 6 percent slopes	28.25	40.2%		lle	0	90	63	58	59	63
J92C2	Buse-Vienna complex, 6 to 12 percent slopes, moderately eroded	15.40	21.9%		IIIe	0	76	54	50	49	54
J79B	Vienna-Brookings complex, 1 to 6 percent slopes	10.93	15.6%		lle	3839	94	68	58	57	68
J73D2	Buse clay loam, 12 to 18 percent slopes, moderately eroded	7.07	10.1%		IVe	0	63	48	47	46	48
J93A	Hidewood-Badger complex, 0 to 2 percent slopes	6.99	10.0%		llw	0	92	70	59	61	69
J91B	Darnen loam, stratified substratum, 2 to 6 percent slopes	1.61	2.3%		lle	0	97	70	60	64	69
			Weighte	d Average	2.42	597.3	85.2	*n 61.2	*n 55.3	*n 55.5	*n 61

^{*}n: The aggregation method is "Weighted Average using all components" *c: Using Capabilities Class Dominant Condition Aggregation Method

1	DEB VIERHUF				200	22	PRCL#	15-00	003-005	RCPT#		4543	
	NTY AUDITOR -	TREASURE	R		202	23	TC			3.4	5 2	4,905	
P.O. BOX 79 IVANHOE, MN 56142-0079					PROPER' STATEM						Classification		
	507-694-1522			VERD	I TWP			Payable			22	2023	
www.l	incolncounty-mi	n.us				Step	Estimate	d Marke	et Value:	345,2	.00	490.500	
						1 · 1	Homeste	ad Eval	usion:				
Dranarty ID N	umbar. 15.00	002 005				1 4 1	Taxable I			345,2	00	490,500	
• •	umber: 15-00 cription: SECT		00 PANG-46			- I			pired Excls:		.00	100,000	
	ACT BEG SE (Property				STD A	GRI NON-HSTI	
	E 1943.48' THE						Sent in M	arah 201	22				
						Step	Sent in ivi	aicii 202		sed Tax			
) 1			e Special Asse			1,768.00	
XOCHITL ENT	ERPRISES LLI	_P		14314-T		2	Sent in N	ovembe		_		,	
803 BEST POI						Step	First had	4 Tawas		x Statement		070.00	
MADISON	SD 57042			ACRES	98.68	,	First hal Second					879.00 879.00	
						3			e in 2023			1,758.00	
							000	\Box		e eligible for one	or even	two refunds to	
							ФФ REFUN		Read the hac	reduce your pr		ax. d out how to apply.	
							Taxes Pa			i oj inis siaiemer	2023		
1 Heathis a	mount on Form M1F	PR to see if you	ı are eligible for s	homestead c	redit refund							.00	
	gust 15th. IF BOX IS		•										
-	amounts on Form								.00				
Property Tax	3. Property taxes		, ,	and process to the same					1,831.45			1,892.39	
and Credits	4. A. Agricultural a						1		.00			.00	
	=						1		111.45			134.39	
	5. Property taxes								1,720.00			1,758.00	
Property Tax	6. County								1,355.98			1,409.64	
by Jurisdiction									140.08			148.18	
	8. State General 1						1		.00			.00	
	9. School District:	404	A. Voter appro	ved levies					74.29			57.58	
			B. Other local I	evies					127.18			119.20_	
	10. Special Taxing	Districts:	A. SOUTH	WEST REG	IONAL DI	EV			5.21			5.69	
			B. LINCOLI	N HRA					17.26			17.71	
			C.										
			D.										
	11. Non-school vot												
	12. Total property		cial assessments						1,720.00			1,758.00	
Special Assess on Your Prope		. A.											
on rour Prope	ity	B. C.											
		D.											
		E.											
14. YOUR TO	TAL PROPERTY T		CIAL ASSESSM	ENTS					1,720.00			1,758.00	
												_	
2nd Half Pay Stub 20	23 DETACH AND MAKE C	HECKS PAYABL	STUB WITH YOUR LE TO: LINCOLN CO ED A PENALTY. SE	OUNTY AUDTR	REAS.	1 1st Half Pay Stub 2	023 DE	MAKE CH	RETURN THIS ST ECKS PAYABLE T L BE CHARGED A	O: LINCOLN CO	JNTY AL	JDTREAS.	
						DDOL "	45.0000	005		DODT"	15.40		
PRCL#	15-0003-005		RCPT#	4543		PRCL#	15-0003	-005		RCPT#	4543		
AGRI NON-HS	סוט					AGRI NON	-HS1D						
AMOUNT DUE						AMOUNT D	UE		TOTAL TAX			1,758.00	
NOVEMBER 15, 2023 2ND HALF TAX					879.00	MAY 15, 20	23		1ST HALF TA	X		879.00	
		PENALTY							PENALTY				
NO RECEIPT SENT U		TOTAL					\$100.00 OR LE		TOTAL				
YOUR CANCELLED CHI	NTERPRISES L	LID		14314-T		XOCHITL	ENITEDDI		IID		14314		
	OINT DRIVE			1701471		803 BEST			. LL I		1-1-012	τ Ι	
MADISON	SD 57042	2				MADISON) 57042					
	· · · ·						3.						
			LINCOLNIC	NINTY AUD.	TDEAC					LINCOLNIC	OUNTY	AUD TREAC	
LIST ADDRESS CORRECTION ON BACK.	☐ CHECK [☐ COUNTER☐ MAIL	P. IVANHOE	DUNTY AUD ⁻ O. BOX 79 E, MN 56142-0 7-694-1522		LIST ADDRE CORRECTION ON BACK	ON □		☐ COUNTER	P. IVANHO	O. BO	56142-0079	